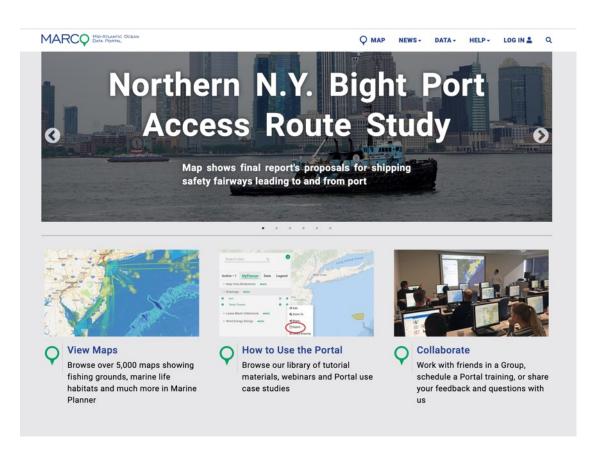
Using the Mid-Atlantic Ocean Data Portal to Understand Maritime Patterns

MAY 6 2022

Nick Napoli
MARCO Senior Advisor
NROC Executive Director

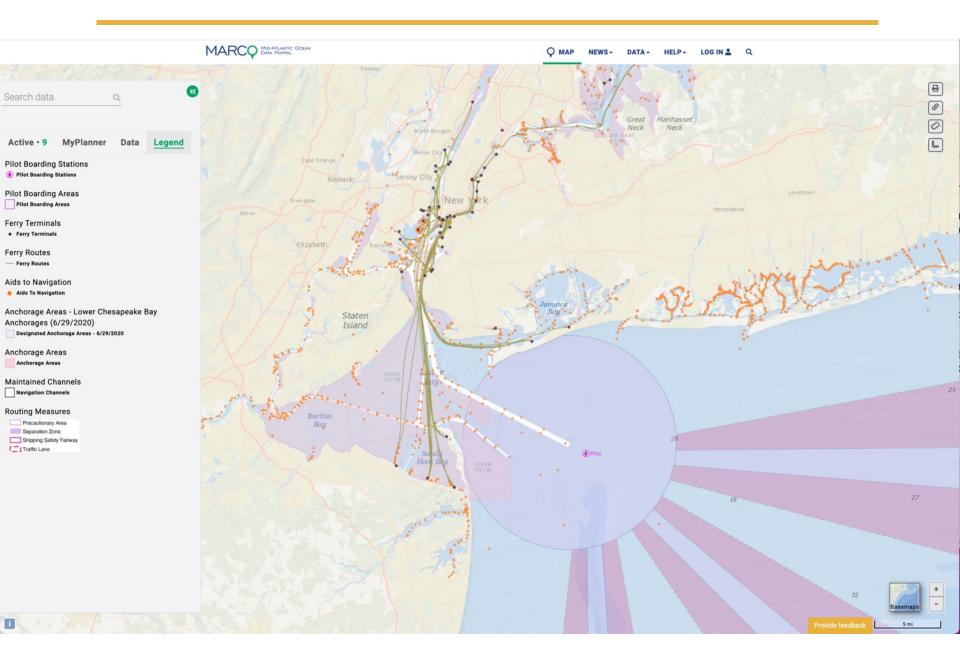
What's on the Portal?



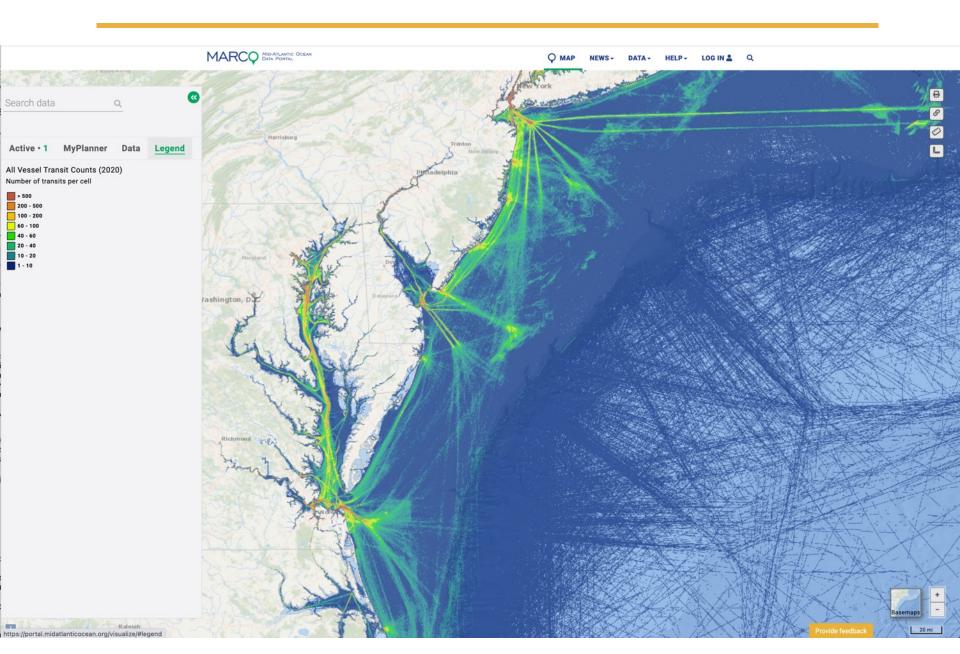
- Map products showing the footprint and changes over time for ocean activities and ecological resources
- Instructional and educational resources: Portal blog, "Ocean Stories," webinars
- Tools for users to share maps and collaborate in groups

portal.midatlanticocean.org

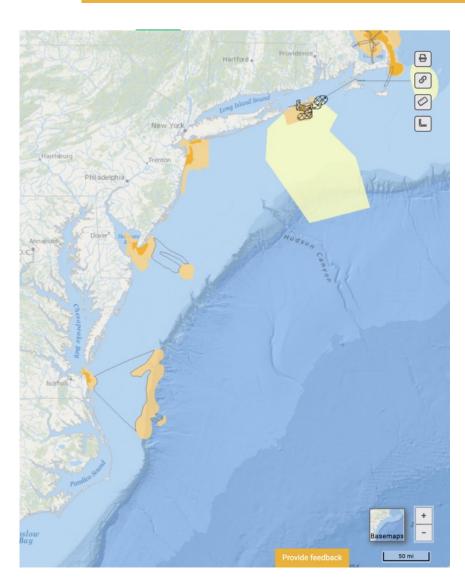
Maritime Data on the Portal



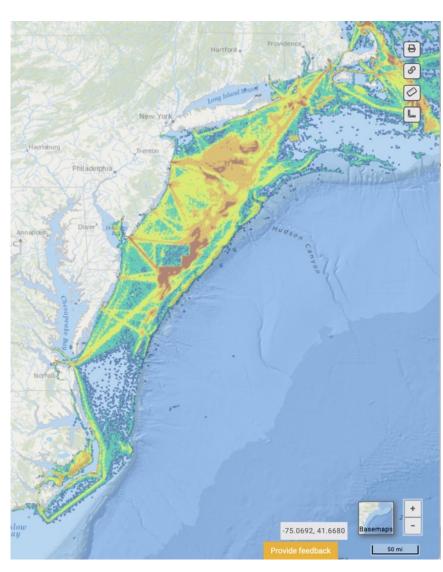
Maritime Data on the Portal



Maritime Data on the Portal

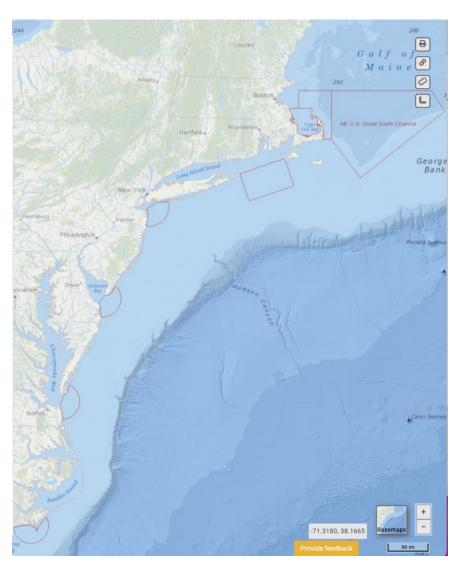


Whale and Dolphin Watch

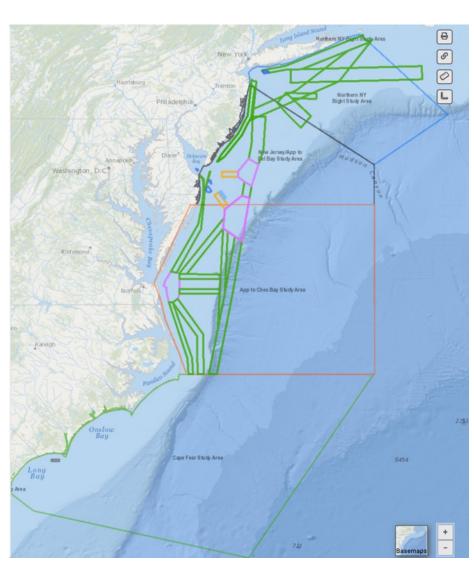


Scallop Vessel Activity 2015-2016

Management Actions Data on the Portal

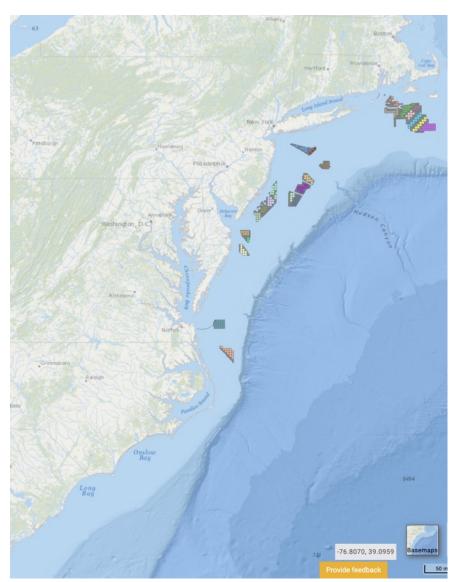


RW Seasonal Management Areas

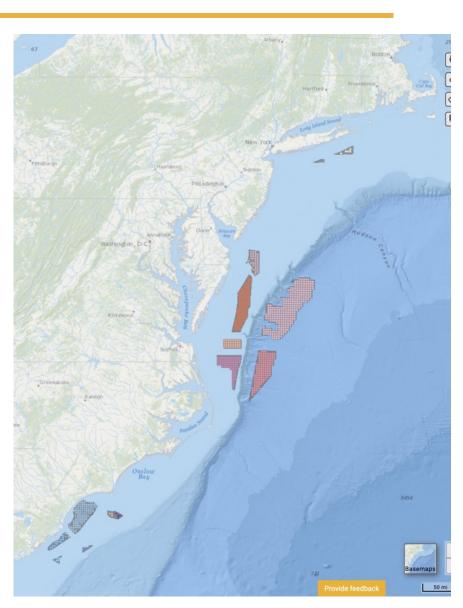


Port Access Route Studies

Management Actions Data on the Portal



Active Offshore Wind Leases



Wind Energy Planning Areas

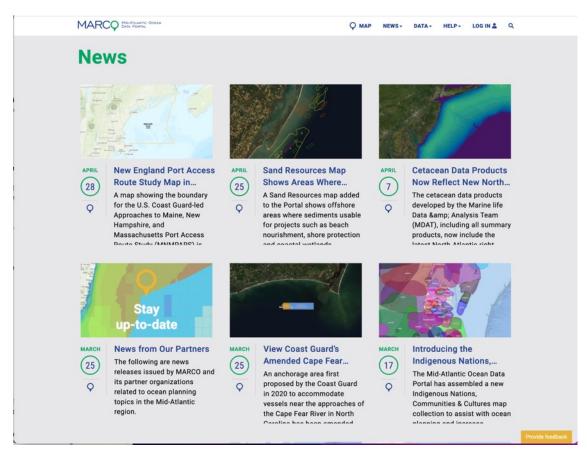
Summary of Data Requests and Potential Future Work

- Port to port routes
- Space launch and recovery areas
- Potential conflicts such as anchoring and cables
- Potential future conditions:
 - Recent and planned changes in port infrastructure and potential resulting changes in maritime patterns
 - Deepening channels and resulting maritime patterns
 - Increased use of autonomous vessels
- Additional management actions that may affect future conditions

Maritime Outreach

- USCG Districts 1 & 5
- Associations North Atlantic Ports Association, Chamber of Shipping of America, Pilots' Associations
- Port and Harbor Committees
- Whale and dolphin watch operators
- Fishing industry through the fishery management councils, RODA, individual fishing sector representatives and associations

Contacts and More Information



Nick Napoli nicknapoli01@gmail.com

Karl Vilacoba kvilacob@monmouth.edu

